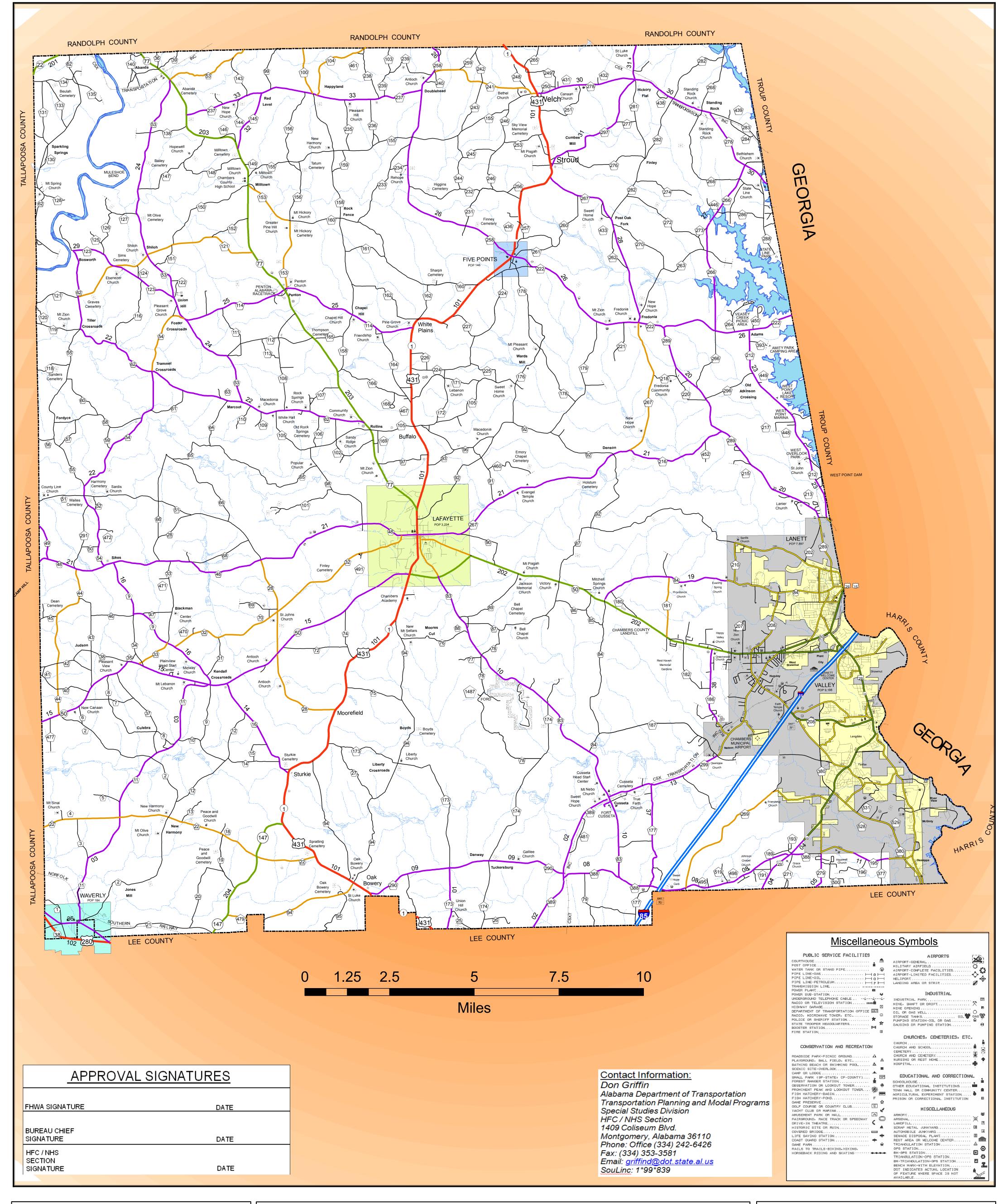
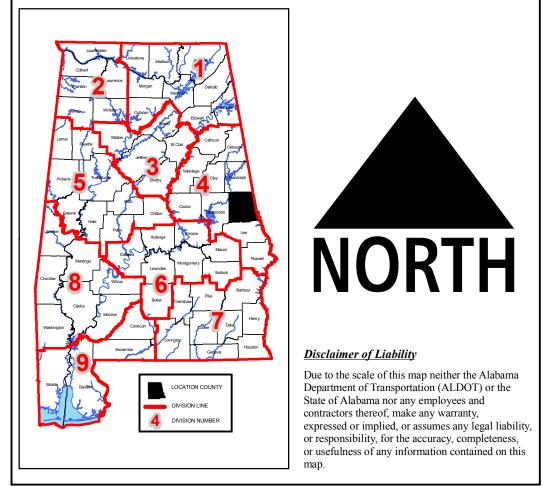
CHAMBERS COUNTY HIGHWAY FUNCTIONAL CLASSIFICATION SYSTEM

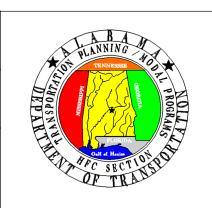




CHAMBERS COUNTY - 09

ALABAMA DEPARTMENT OF TRANSPORTATION Highway Functional Classification Transportation Planning / Modal Programs Bureau

NAME	DATE	COMMENTS	FH\	WA APPROVAL DATE
			1	2000
D.H. GRIFFIN	12/05/2008	FR. BOSWORTH SOUTH - MINOR COLLECTOR TO LOCAL(CR 62)	DATE June 2, 2009	
		[· · · · · · · · · · · · · · · · · · ·		
D.H. GRIFFIN	12/05/2008	FR. COUNTY LINE NORTH - MINOR COLLECTOR TO LOCAL(CR_62)	DRAWN BY:	D.H. GRIFFIN
			DATE DRAWN:	DECEMBER 5, 2008
D.H. GRIFFIN	6/4/2009	FR. CR 299 TO VALLEY URBAN LIMITS - LOCAL TO		
D.H. OKII I IIV	0/4/2009	URBAN COLLECTOR - HFC #1V38 CR 186	j	
D.H. GRIFFIN	6/4/2009	FR. VALLEY URBAN LIMITS NORTH TO SR 50 - LOCAL		
		TO MAJOR COLLECTOR - HFC #38 CR 186	1	
			[
			1	



GIS.County

			AVAILABLE		SPACE IS NOT			
Legend Functional Classification Urban Interstate - 11 Freeway - 12 Urban Principal Arterial - 14 Urban Minor Arterial - 16			Proposed Functional Class Urban Interstate - 11 Freeway - 12 Urban Principal Arterial - 14					
— Coll — Rura	an Minor Arterial - ´ ector - 17 al Interstate - 1 al Principal Arterial		■ Urban Minor Arterial - 16 ■ Collector - 17 ■ Rural Interstate - 1 ■ Rural Principal Arterial - 2					
— Rura	al Minor Arterial - 6 al Major Collector - al Minor Collector -		Rural Minor Arterial - 6 Rural Major Collector - 7 Rural Minor Collector - 8					
Miscellaneous Items								
	OpenWater_ALDOTDivisions NHD_by_County	00	INTERSTATE	Char CITY	mbers County Cities			
GIS_	Swamp_Marsh_HR_NHDWB_County	00	US ROUTES		Five Points			
	NSDATA.urban_large NSDATA.urban_large_study	00	STATE ROUTES		Lafayette Lanett			
TRA	NSDATA.urban_small	00	COUNTY ROADS	4	Valley			

FOREST ROADS

MAP SCALE

Waverly